Predicting Present and Future Distribution Ranges of an Endemic Flea Beetle, Psylliodes anatolicus Gök and Çilbiroğlu 2004 (Coleoptera: Chrysomelidae) in Türkiye

Ergin TURANTEPE*10, İsmail SEN20

¹Süleyman Demirel University, Faculty of Medicine, Department of Medical Biology, 32260, Isparta, Türkiye

²Isparta University of Applied Science, Faculty of Technology, Department of Biomedical Engineering, 32200, Isparta, Türkiye

(Alınış / Received: 20.01.2022, Kabul / Accepted: 11.04.2022, Online Yayınlanma / Published Online: 20.08.2022)

Abstract: This study aimed to construct species distribution models (SDMs) to Species distribution predict present and future (2050 and 2070) potential distribution ranges of the endemic leaf beetle Psylliodes anatolicus Gök and Çilbiroğlu, 2004 under different climate change scenarios (Representative Concentration Pathway (RCP) 4.5 and **Bioclimatic variables** 8.5). The distribution records were gathered from the related literature and

mountain ecosystems.

unpublished data of the authors. SDMs were constructed by the maximum entropy (MaxEnt) method using the bioclimatic variables of Community Climate System Model 4 (CCSM4). As a result of this study, the most effective bioclimatic factors determining the distribution of species were isothermality, temperature seasonality, and mean temperature of the wettest quarter. The SDM conducted for the present distribution showed that the species may occur in large parts of the Aegean and Mediterranean Regions of Türkiye, beyond the known records. The SDMs for 2050 and 2070 suggest that the range of the species will shrink considerably or go extinct totally in the next 50 years, probably due to the changing climate. In conclusion, this study revealed that changing climate threatens the endemic members of Anatolian biodiversity, especially the endemic species living in

Endemik Yaprak Böceği, *Psylliodes anatolicus* Gök ve Çilbiroğlu 2004'un (Coleoptera: Chrysomelidae) Türkiye'deki Şimdiki ve Gelecekteki Dağılış Alanının Tahmin Edilmesi

Anahtar Kelimeler

Keywords

modeling,

Extinction

Maxent,

Niche.

Tür dağılım modellemesi, Maxent, Biyoiklimsel değişkenler, Niş, Nesli tükenme

Öz: Çalışmada, endemik yaprak böceği Psylliodes anatolicus Gök ve Çilbiroğlu, 2004'nın günümüz ve farklı iklim değişikliği senaryolarına (Representative Concentration Pathway (RCP) 4.5 ve 8.5) göre gelecekteki (2050 ve 2070) potansiyel yayılış alanlarının tahmin edilmesi için tür dağılım modellerinin yapılması amaçlanmıştır. Türün dağılış kayıtları ilgili literatür ve yazarların yayınlanmamış kayıtlarından derlenmiştir. Türün günümüz ve gelecekteki dağılışları Community Climate System Model 4 (CCSM4) iklim değişikliği senaryolarına göre maksimum entropi (MaxEnt) metodu kullanılarak tahmin edilmiştir. Çalışmanın sonucunda, izotermallik, en nemli çeyreğin ortalama sıcaklığı ve mevsimsel sıcaklık türün dağılışını belirleyen en etkili biyoiklimsel faktörler olarak bulunmuştur. Günümüz dağılış modeli, bilinen yayılış alanının aksine, türün Ege ve Akdeniz bölgelerinin büyük bir bölümünde bulunabileceğini ortaya koymuştur. Gelecek dağılış modelleri ise, türün dağılış alanının iklim değişikliği nedeniyle 2050 ve 2070 dönemlerinde oldukça daralacağını veya hatta gelecek 50 yıl içinde neslinin tükenebileceğine işaret etmiştir. Bu çalışma değişen iklime bağlı olarak, dağ ekosistemlerinde yaşayan endemik türlerin başta olmak üzere, tüm Anadolu endemik biyoçeşitliliğinin tehdit altında olduğuna işaret etmektedir.

1. Introduction

The genus *Psylliodes* Latreille, 1829 includes about 250 species worldwide and 48 in Türkiye. Among

these species, P. anatolicus Gök and Çilbiroğlu, P. cerenae Gök, Doguet and Çilbiroğlu, P. diversicolor Nadein, P. dogueti Warchałowski, P. ridenda Nadein, P. taurica Leonardi, and P. yalvacensis Gök are endemic to Türkiye [1, 2]. It is known that *P. anatolicus, P. cerenae*, and *P. yalvacensis* are belonging to the *picinus* species group. Of these species, *P. cerenae* feeds on Poaceae, while *P. anatolicus* and *P. yalvacensis* on Fagaceae (*Quercus*).

All of these three species were distributed sympatrically in Southwestern Türkiye [1, 3-5]. *P. cerenae* is known from Antalya and Isparta Provinces and *P. yalvacensis* was reported only from Isparta Province. Also, *P. anatolicus* is known from a wider range than the other two species and recorded from Antalya, Aydın, Isparta, Konya and Diyarbakır Provinces [4, 6-11] (Figure 1, Table 1). Although the taxonomy of endemic *Psylliodes* species mentioned here is well known, information on their ecology is limited to the host plant records only. Also, information on range limits is restricted to the faunistic records [4, 6-9, 11].

Table 1. Species distribution data.

Province	District	Coordinates
Isparta	Gelendost	31.17500,38.15000
Burdur	Gölhisar	37.13333,29.50000
Isparta	Center	30.48016,37.86314
Isparta	Center	30.76690,37.53815
Antalya	Kumluca	30.26783,36.63700
Isparta	Eğirdir	30.87418,37.62858
Isparta	Şarkikaraağaç	31.37218,38.04001
Aydın	Didim	27.41076,37.55501
Diyarbakır	Çermik	39.46400,38.17300
Konya	Akşehir	31.40089,38.35431
Isparta	Eğirdir	30.83033,37.73911
Antalya	Korkuteli	30.38470,36.88058

For more than two centuries, the distribution area of a species is one of the most fundamental subject matter which has been studied by biogeographers. Also, how the distribution area of the species changes through time is another fundamental subject of biogeography [12, 13]. Species distribution models (SDMs) predict possible distribution areas by combining statistical

modeling methods, which predicts a model that might mathematically explain the dataset, with georeferenced records of the species and the environmental variables [14-17]. SDMs have been more frequently used during the last two-three decades [18, 19]. Thus, SDMs are of great use to evaluate the potential range of species whose distribution areas are not exactly known [20].

Among the endemic *Psylliodes* species mentioned here, *P. anatolicus* establishes populations consisting of a large number of individuals on oak trees within its range [8]. Therefore, this species is likely to cause increment losses in oak trees. From this perspective, it is important to know the exact distribution range of *P. anatolicus*. In this study, the aim was to predict present and future (2050 and 2070) potential distribution ranges of the endemic leaf beetle *P. anatolicus*, which is discontinuously distributed in Southwestern Türkiye, under different climate change scenarios (RCP 4.5 and RCP 8.5) according to Community Climate System Model 4 (CCSM4) model.

2. Material and Method

2.1. Species occurrence and environmental data

Species distribution data were acquired from the related literature and unpublished data of the authors [4,6-11] (Figure 1, Table 1). All of the nineteen bioclimatic variables were downloaded from WorldClim [21]. Before the modeling, highly correlated (r > 0.75) variables were removed to build a more robust model. To do that, correlations among the variables were determined by using ENMTools v1.0 and raster v3.5-11 packages in RStudio [22-24] and excluded from the analysis [25, 26].

2.2. Species distribution modeling (SDM)

SDMs had been carried out using the present and future (2050 and 2070) bioclimatic variables and one optimistic (RCP4.5) and one pessimistic (RCP8.5)

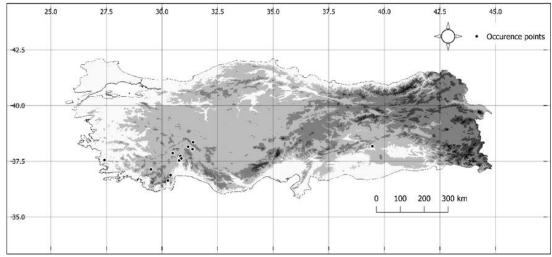


Figure 1. Sampling points of *Psylliodes anatolicus* in Türkiye. 286

E. Turantepe and İ. Şen / Predicting Present and Future Distribution Ranges of an Endemic Flea Beetle, *Psylliodes anatolicus* Gök and Çilbiroğlu 2004 (Coleoptera: Chrysomelidae) in Türkiye

climate change scenarios of the CCSM4 global climate model [27]. The resolutions of rasters of the bioclimatic variables were at 30 arc-seconds. During modeling, feature types had been selected linear and quadratic according to used occurrence number (>10) and jackknife test had been used to define the importance of bioclimatic variables [28-30]. The model had been conducted with 10.000 background samples to train the model. Model success was evaluated by using the area under the curve (AUC) score, which calculates the area under Receiver Operating Characteristic Curve (ROC). MaxEnt version 3.4.1 was used to model the distribution of the species [31,32]. In the end, four threshold values had selected when potential distribution maps have created. These thresholds were unsuitable (0-0.25), moderately suitable (0.25-0.50), suitable (0.50-0.75) and very suitable (0.75-1.0).

3. Results

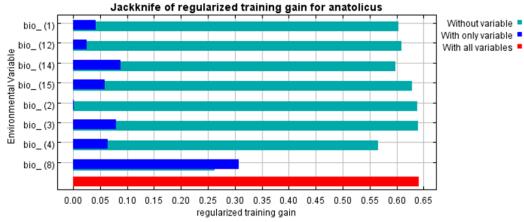
The bioclimatic variables strongly correlated with each other were determined and removed from the

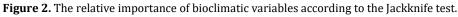
data set. Models were performed with the remaining variables: BIO1, BIO2, BIO3, BIO4, BIO8, BIO12, BIO14 and BI015 (Table 2). Results showed that the models had a strong predictive ability with the AUC values in the range of 0.881-0.894. According to the jackknife test, variables, which make the biggest contribution to the presence of the species, are isothermality (BIO3), mean temperature of the wettest quarter (BIO8) and precipitation of driest month (BI014), while the variables that cause the biggest loss with its absence are temperature seasonality (BIO4) and mean temperature of the wettest quarter (BIO8) (Figure 2). According to the relative contributions of the bioclimatic variables to the model, mean temperature of the wettest guarter and temperature seasonality were the most crucial bioclimatic variables that determine species distribution.

The model showed that the current potential distribution range of the species is much wider than its presently known distribution area (Figure 3). SDM suggests that species could be distributed in a large part of the Aegean and Mediterranean Regions, plus

Table 2. Bioclimatic variables used and their correlated variables (r > 0.75). Code of the bioclimatic variables used in the study are shown with asterisk.

Code	Bioclimatic variables	Correlated variables (r > 0.75)
BIO1*	Annual Mean Temperature	BIO5, BIO6, BIO9, BIO10, BIO11
BIO2*	Mean Diurnal Range	
BIO3*	Isothermality	
BIO4*	Temperature Seasonality	BIO7
BIO5	Max Temperature of Warmest Month	BIO1, BIO9, BIO10
BIO6	Min Temperature of Coldest Month	BIO 1, BIO 10, BIO 11
BIO7	Temperature Annual Range	BIO4
BI08*	Mean Temperature of Wettest Quarter	
BIO9	Mean Temperature of Driest Quarter	BIO1, BIO5, BIO10
BIO10	Mean Temperature of Warmest Quarter	BIO1, BIO5, BIO6, BIO9, BIO11
BIO11	Mean Temperature of Coldest Quarter	BIO1, BIO6, BIO10
BI012*	Annual Precipitation	BIO13, BIO16, BIO19
BIO13	Precipitation of Wettest Month	BIO12, BIO16, BIO19
BI014*	Precipitation of Driest Month	BI017, BI018
BI015*	Precipitation Seasonality	BI018
BI016	Precipitation of Wettest Quarter	BIO12, BIO13, BIO19
BI017	Precipitation of Driest Quarter	BI014, BI018
BIO18	Precipitation of Warmest Quarter	BIO14, BIO15, BIO17
BI019	Precipitation of Coldest Quarter	BI012, BI013, BI016





the Southeastern and Central Anatolian Regions of Türkiye. The most suitable distribution areas includes Afyonkarahisar, Aksaray, Ankara, Antalya, Burdur, Çanakkale, Denizli, Eskişehir, Isparta, İzmir, Karaman, Kırıkkale, Kırşehir, Konya, Kütahya, Manisa, Mersin, Uşak and Yozgat Provinces. According to SDMs of 2050 and 2070, the present possible distribution area will extremely shrink. The models based on the RCP4.5

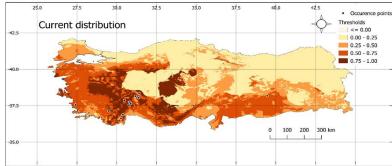


Figure 3. The current potential distribution range of Psylliodes anatolicus

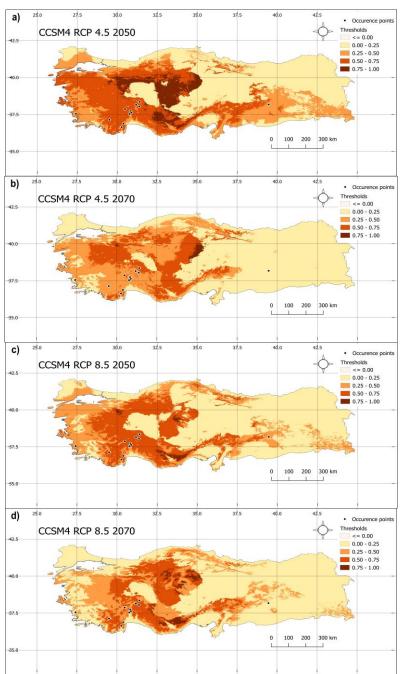


Figure 4. The potential distribution ranges of *Psylliodes anatolicus* in a) 2050 and b) 2070 for RCP 4.5 climate scenario and in c) 2050 and d) 2070 for RCP 8.5 climate scenario.

scenario show that the suitable niches for the species will substantially disappear throughout Anatolia, except Central Anatolia Region (Figure 4a-b) while the models based on the RCP8.5 scenario put forward that there will be suitable habitats at both Central Anatolia Region and Mediterranean Region for *P. anatolicus* (Figure 4c-d).

4. Discussion and Conclusion

Correlation analysis presented that there are eleven strongly correlated bioclimatic variables. The remaining eight bioclimatic variables are related to both temperature and precipitation. This shows that the range of the species is limited not only by temperature but also by humidity. It is known that temperature has a significant impact on insects from growth rates, metabolism, and body size to life history, geographic ranges, and species diversity [33]. Also, temperature seasonality defines the thermal tolerance limits of a species [34,35]. Most probably, temperature seasonality determines the elevation-dependent distributions of this species. Thus, the species seems to be a thermal specialist has narrower elevation ranges. On the other hand, increased precipitation is known to have a substantial impact on insects by limit insect flight ability [36]. Thus, the species most probably prefers areas with relatively dry summer seasons because precipitation limits its flying capacity.

Studies conducted on other leaf beetle species have also presented that isothermality (BIO3), temperature seasonality (BIO4) and mean temperature of the wettest quarter (BIO8) are determinants of the of distribution some Galerucinae and Cryptocephalinae species such as *Aphthona alcina*, *A*. perrisi, А. wagneri (BIO4, BI09, BI015), Neocrepidodera ligurica and N. melanostoma (BIO3, BIO4, BIO6, BIO8, BIO18, BIO19), N. cyanescens concolor and N. cyanescens cyanescens (BIO3, BIO4, BIO6, BIO8, BIO18), N. corpulenta and N. rhaetica BIO4, BI06, BI08, BI018, (BIO3, BI019), Cryptocephalus bari (BIO2, BIO3, BIO17), and C. bameuli (BIO3, BIO14) [20,37,38,39]. According to our model, the suitable current distribution range of P. anatolicus is very large covering from Aegean, Mediterranean, and also Southeastern Anatolian Regions, plus some parts of the Central Anatolia. Future SDMs suggested that the suitable range of the species would have been extremely shrunk up, to 2070, possibly because of climate change as the isothermality (BIO3), temperature seasonality (BIO4) and mean temperature of the wettest quarter (BIO8) are the main determinants of the species range. In general, the survival chance of a species under climate change is dependent on the ability to shift its range towards suitable habitats. [40-42]. However, the SDM for 2050 and 2070 showed that the species would not find suitable and very suitable habitats fitting to its ecological requirements. As a result, it can be concluded that the species will have to distribute in

harsh conditions (unsuitable and moderately suitable habitats) in terms of its ecological requirements. On the other hand, it was proved that some *Quercus* species may also have to change their distribution range in Türkiye because of changing climate [43,44]. It is a known fact that the species with smaller distribution ranges and with narrow habitat breadths are more at risk than others [45]. In conclusion, similarly, the present study showed that this phytophagous and endemic leaf beetle species with a small distribution range would survive as small isolated populations because both itself and its host plants (*Quercus* spp.) are adversely affected by the changing climate.

Declaration of Ethical Code

In this study, we undertake that all the rules required to be followed within the scope of the "Higher Education Institutions Scientific Research and Publication Ethics Directive" are complied with, and that none of the actions stated under the heading "Actions Against Scientific Research and Publication Ethics" are not carried out.

References

- Döberl, M. 2010. Subfamily Alticinae. pp. 491– 563. Löbl, I., Smetana, A. ed. 2010. Catalogue of Palaearctic Coleoptera. Volume 6: Chrysomeloidea. Apollo Books, Stenstrup, 924 pp.
- [2] Ekiz, A. N., Şen, İ., Aslan, E. G., Gök, A. 2013. Checklist of leaf beetles (Coleoptera: Chrysomelidae) of Turkey, excluding Bruchinae. Journal of Natural History, 47(33-34), 2213-2287.
- [3] Gök, A., Doguet, S., Çilbiroğlu, E. G. 2003. *Psylliodes cerenae* sp. nov., a new Alticinae species from Southwest Turkey (Coleoptera: Chrysomelidae). Annales Zoologici 53(2), 201-202.
- [4] Gök, A., Çilbiroğlu, E. G. 2004. A new species of the genus *Psylliodes* Latreille (Coleoptera: Chrysomelidae) from Turkey. Zootaxa, 440(1), 1-6.
- [5] Gök, A. 2005. *Psylliodes yalvacensis* sp. n.(Coleoptera: Chrysomelidae, Alticinae) from Turkey. Biologia, 60, 133-135.
- [6] Şen, İ., Gök, A. 2009. Leaf beetle communities (Coleoptera: Chrysomelidae) of two mixed forest ecosystems dominated by pine-oak-hawthorn in Isparta province, Turkey. Annales Zoologici Fennici, 46 (3), 217-232.
- [7] Aslan, E. G. 2010. Comparative diversity of Alticinae (Coleoptera: Chrysomelidae) between Çığlıkara and Dibek nature reserves in Antalya, Turkey. Biologia, Bratislava, 65 (2), 316-324.

- [8] Şen, İ., Gök, A. 2014. Leaf beetle (Coleoptera: Chrysomelidae) communities of Kovada Lake and Kızıldağ national parks (Isparta, Turkey): assessing the effects of habitat types. Entomological Research, 44 (3), 176–190.
- [9] Bayram, F., Aslan, E. G. 2015. Comparation of Alticini (Coleoptera: Chrysomelidae: Galerucinae) species diversity in different habitats selected from Bafa Lake Natural Park (Aydın) basin with a new record for Turkish fauna. Turkish Journal of Entomology, 39(2), 147-157.
- [10] Şimşek, A., Bolu, H. 2017. Diyarbakır İli antepfistiği *Pistacia vera* L. bahçelerindeki zararlı böcek faunasının belirlenmesi. Dicle Üniversitesi Fen Bilimleri Enstitüsü Dergisi, 6(2), 43-58.
- [11] Aslan, E. G. 2018. Alticini (Coleoptera: Chrysomelidae) species occurring on Akşehir extensions (Konya) of the Sultan Mountains, Turkey. Biological Diversity and Conservation, 11(3), 122-125.
- [12] Brown, J. H., Stevens, G. C., Kaufman, D. M. 1996. The geographic range: size, shape, boundaries, and internal structure. Annual Review of Ecology and Systematics, 27, 597–623.
- [13] Ebach, M. C. 2015. A History of Biogeography for the Twenty-First Century Biogeographer. pp. 1-20. Ebach, M. C. 2015. Origins of Biogeography Springer, Dordrecht, 185 pp.
- [14] Elith, J., Leathwick, J. R. 2009. Species distribution models: ecological explanation and prediction across space and time. Annual Review of Ecology, Evolution and Systematics, 40, 677–697.
- [15] Franklin, J. 2010. Mapping Species Distributions: Spatial Inference and Prediction. Cambridge University Press, Cambridge, 320 pp.
- [16] Elith, J., Franklin, J. 2013. Species distribution modelling. pp. 692–705. Levin, S. A. ed. 2013. Encyclopedia of Biodiversity. Academic Press, Waltham, MA, 5504 pp.
- [17] Moses, A. 2017. Statistical modeling and machine learning for molecular biology. Chapman and Hall/CRC, New York, 280 pp.
- [18] Guisan, A., Thuiller, W. 2005. Predicting species distribution: offering more than simple habitat models. Ecology Letters, 8(9), 993-1009.
- [19] Dambach, J., Rödder, D. 2010. Applications and future challenges in marine species distribution modeling. Aquatic Conservation: Marine and Freshwater Ecosystems, 21(1), 92–100.
- [20] Brunetti, M., Magoga, G., Iannella, M., Biondi, M., Montagna, M. 2019. Phylogeography and species distribution modelling of Cryptocephalus barii (Coleoptera: Chrysomelidae): is this alpine endemic species close to extinction? ZooKeys, 856, 3-25.

- [21] Hijmans, R. J., Cameron, S. E., Parra, J. L., Jones, P. G., Jarvis, A. 2005. Very high resolution interpolated climate surfaces for global land areas. International Journal of Climatology: A Journal of the Royal Meteorological Society, 25(15), 1965-1978.
- [22] Hijmans, R. J. 2021. Package 'raster' Geographic Data Analysis and Modeling. https://cran.rproject.org/web/packages/raster/index.html (Date Accessed: 10.12.2021).
- [23] RStudio Team 2021. RStudio: Integrated Development Environment for R. RStudio, PBC, Boston, MA. http://www.rstudio.com/. (Date Accessed: 10.12.2021).
- [24] Warren, D. L., Matzke, N. J., Cardillo, M., Baumgartner, J. B., Beaumont, L. J., Turelli, M., Glor, R. E., Huron, N. A., Simões, M., Iglesias, T. L. Piquet, J. C., Dinnage, R. 2021. ENMTools 1.0: an R package for comparative ecological biogeography. Ecography, 44(4), 504-511.
- [25] Elith, J., Kearney, M., Phillips, S. 2010. The art of modelling range shifting species. Methods in Ecology and Evolution/British Ecological Society 1, 330–342.
- [26] Stohlgren, T. J., Ma, P., Kumar, S., Rocca, M., Morisette, J. T., Jarnevich, C. S., Benson, N. 2010. Ensemble habitat mapping of invasive plant species. Risk Analysis 30, 224–235.
- [27] Gent, P. R., Danabasoglu, G., Donner, L. J., Holland, M.M., Hunke, E. C., Jayne, S. R., Lawrenceits, D. M., Neale, R. B., Rasch, P. J., Vertenstein, M., Worley, P., Yang, Z. L., Zhang, M. 2011. The community climate system model version 4. Journal of Climate, 24(19), 4973-4991.
- [28] Barry, S. C., Elith, J. 2006. Error and uncertainty in habitat models. Journal of Applied Ecology, 43, 413–423.
- [29] Pearson, R. G., Raxworthy, C. J., Nakamura, M., Townsend Peterson, A. 2007. Predicting species distributions from small numbers of occurrence records: a test case using cryptic geckos in Madagascar. Journal of Biogeography, 34, 102– 117.
- [30] Elith, J., Phillips, S. J., Hastie, T., Dudík, M., Chee, Y. E., Yates, C. J. 2010. A statistical explanation of MaxEnt for ecologists. Diversity and distributions, 17(1), 43-57.
- [31] Phillips, S. J., Anderson, R. P., Schapire, R. E. 2006. Maximum entropy modeling of species geographic distributions. Ecological Modelling, 190, 231–259.
- [32] Phillips, S. J., Anderson, R. P., Dudík, M., Schapire, R. E., Blair, M. E. 2017. Opening the black box: an open-source release of Maxent. Ecography, 40, 887–893.

- [33] Angilletta, M. J. 2009. Thermal Adaptation: A Theoretical and Empirical Synthesis. Oxford University Press, New York. 302 pp.
- [34] Janzen, D. H. 1967. Why mountain passes are higher in the tropics. The American Naturalist, 101(919), 233-249.
- [35] Ghalambor, C. K., Huey, R. B., Martin, P. R., Tewksbury, J. J., Wang, G. 2006. Are mountain passes higher in the tropics? Janzen's hypothesis revisited. Integrative and Comparative Biology, 46(1): 5-17.
- [36] Gough, L. A., Sverdrup-Thygeson, A., Milberg, P., Pilskog, H. E., Jansson, N., Jonsell, M., Birkemoe, T. 2015. Specialists in ancient trees are more affected by climate than generalists. Ecology and evolution, 5(23), 5632-5641.
- [37] Urbani, F., D'Alessandro, P., Frasca, R., Biondi, M. 2015. Maximum entropy modeling of geographic distributions of the flea beetle species endemic in Italy (Coleoptera: Chrysomelidae: Galerucinae: Alticini). Zoologischer Anzeiger-A Journal of Comparative Zoology, 258, 99-109.
- [38] Cerasoli, F., Thuiller, W., Guéguen, M., Renaud, J., D'Alessandro, P., Biondi M. 2020. The role of climate and biotic factors in shaping current distributions and potential future shifts of European Neocrepidodera (Coleoptera, Chrysomelidae). Insect Conservation and Diversity, 13, 47-62.
- [39] Kubisz, D., Magoga, G., Mazur, M. A., Montagna, M., Ścibior, R., Tykarski, P., Kajtoch, L. 2020. Biogeography and ecology of geographically

distant populations of sibling Cryptocephalus leaf beetles. The European Zoological Journal, 87(1), 223-234.

- [40] Pearson, R. G. 2006. Climate change and the migration capacity of species. Trends in Ecology and Evolution, 21, 111–113.
- [41] Engler, R., Randin, C.F., Vittoz, P., Czáka, T., Beniston, M., Zimmermann, N. E., Guisan, A. 2009. Predicting future distributions of mountain plants under climate change: does dispersal capacity matter? Ecography, 32, 34–45.
- [42] Ozinga W. A., Römermann, C., Bekker, R. M. Prinzing, A., Tamis, W. L. M., Schaminée, J. H. J., Hennekens, S. M., Thompson, K., Poschlod, P., Kleyer, M., Bakker, J. P., van Groenendael, J. M. 2009. Dispersal failure contributes to plant losses in NW Europe. Ecology Letters, 12, 66–74.
- [43] Çoban, H. O., Orucu, O. K., Arslan, E. S. 2020. MaxEnt modeling for predicting the current and future potential geographical distribution of Quercus libani Olivier. Sustainability, 12(7), 2671.
- [44] Babalik, A. A., Sarikaya, O., Orucu, O. K. 2021. The current and future compliance areas of kermes oak (*Quercus coccifera* L.) under climate change in Turkey. Fresenius Environmental Bulletin, 30(1), 406-413.
- [45] Chichorro, F., Juslén, A., Cardoso, P. 2019. A review of the relation between species traits and extinction risk. Biological Conservation, 237, 220-229.